

EMODnet Sea-basin Checkpoints Tender no MARE/2014/09 (lot 1 Arctic)

EMODNET Oil Platform Leak Bulletin

Date: 11/05/2016

The European Marine Observation and Data Network (EMODnet) is financed by the European Union under Regulation (EU) No. 1255/2011 of the European Parliament and of the Council of 30 November 2011 establishing a Programme to support the further development of an Integrated Maritime Policy.





Executive Summary

At 10:27 (BST) on 10/05/2016, OSRL and SINTEF were alerted to the fact that an explosion had occured at 08:15 (CET) on the Prirazlomnaya Platform, 60km off the coast in the Pechora Sea (figure 1). Currently, oil is leaking subsurface, at a rate of $800m^3/day$: this is expected to be reduced to 500 m^3/day following emergency repairs with 24 hours, with the leak being stopped completly within 72 hours.

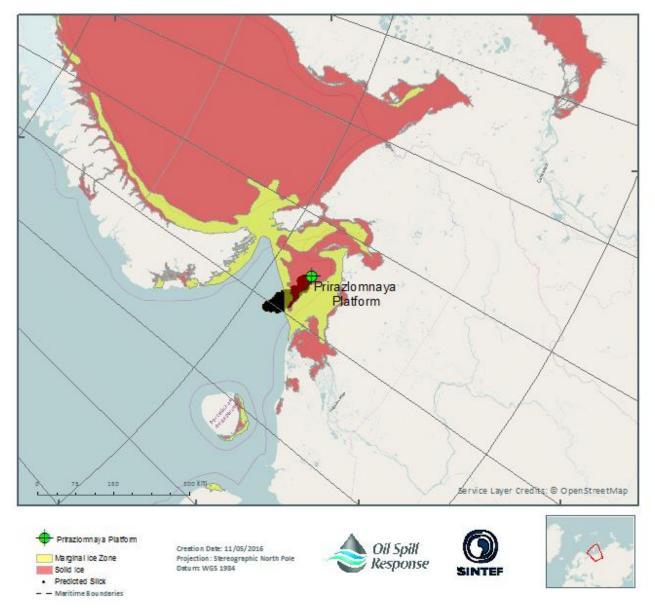


Figure 1:Location of the spill with sea ice forecast on 10-May-2016

(Although this map suggests that oil will emerge from under the ice sheet, the reality is that the ice sheet will move with the slick making access to the oil difficult)

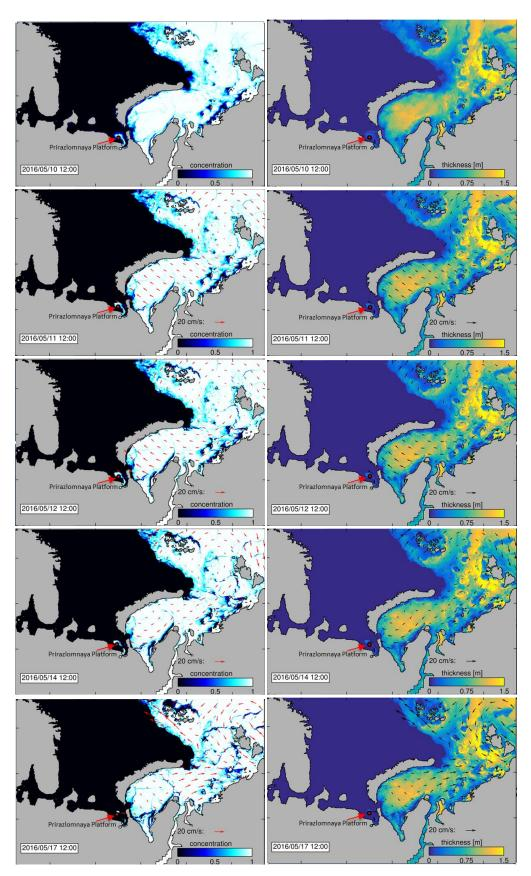


The Pechora sea area is characterised by extremely low temperatures; annual average is -4°C, and being ice-free for only 110 days a year. Wind strength reaches up to 40m/s and wave heights can be as much as 12m. The weather and ice forecast for 10/05/2016 are shown below:

Variable	10-May	11-May	11-May	11-May	11-May	12-May	12-May	13-May	13-May						
	06:00	09:00	12:00	15:00	18:00	21:00	00:00	06:00	12:00	18:00	00:00	12:00	00:00	12:00	00:00
Wind Speed, knots	16	14	14	12	10	10	10	10	11	12	13	15	16	11	5
Wind From Direction, °	63	55	47	50	54	50	50	55	54	72	77	66	60	58	152
Wind Gust, knots	17	15	14	13	11	10	11	10	11	13	14	16	17	12	6
Sig. Wave Height, m	1.2	1	0.9	0.8	0.8	0.7	0.7	0.6	0.5	0.6	0.7	1.1	1.2	1.1	0.7
Cloud Cover, %	95	95	97	97	98	100	100	98	95	92	98	93	95	86	50
Air Temperature, °C	-4	-4	-4	-3	-3	-3	-3	-3	-3	-3	-3	-3	-3	-3	-3
Precipitation, mm/h	0.0	0.0	0.0	0.0	0.0	0.0	0.1	0.0	0.0	0.0	0.1	0.0	0.0	0.0	0.0

The Prirazlomnaya Platform is the main pre-development facility of the Prirazlomnoye oil field. It is used for all production operations, and has been designed so that it can still operate in the extreme conditions.







Method

Modelling was carried out using ASA's OilMap. The information provided in the initial email was used for the setup:

Model Setup					
Release Date	11-May-16				
Release Time	08:15 (GMT +01)				
Latitude Longitude	69° 16′ 4.44″ N 57° 16′ 50.48″ E				
Release Rate	800 m³ /day (0 – 24 hrs) 500 m³ /day (24 – 72 hrs)				
Model Duration	5 days				
Volume Spilled	1800 m³				

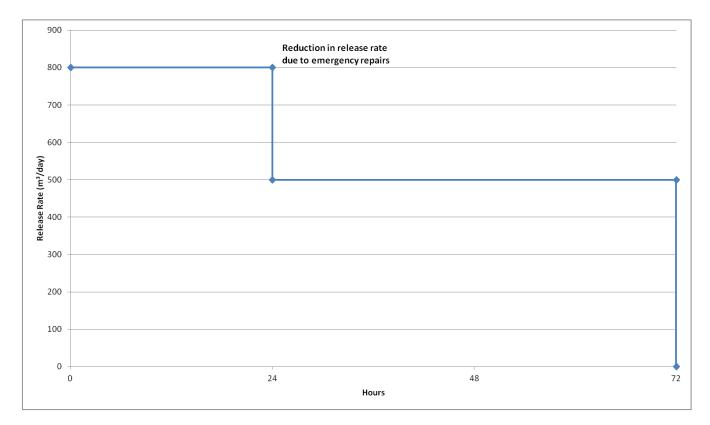


Figure 2: Release rate over 3 day period



Oil was matched using oil from ASA's database:

Oil Matching					
Oil	ARCO Oil	Modelled Oil			
API	23.99	24.8			
Specific Gravity	0.910	0.905			
Viscosity	-	35 cP @ 25 °C			
Wax Content	-	4 %			
Asphaltenes	-	2 %			
Pour Point	-	0°C			

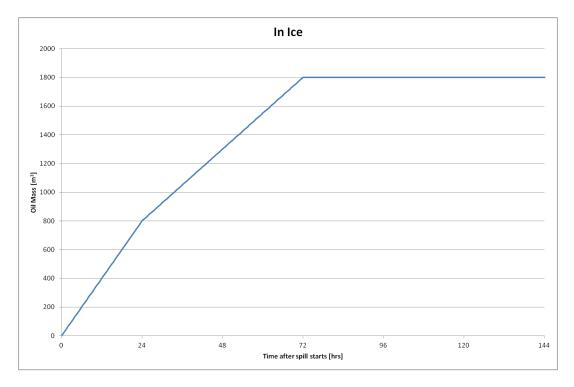
Assumption

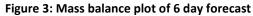
It was assumed that the exact location of the platform was $69^{\circ}16'4.44"N$, $57^{\circ}16'50.48"E$, with a water depth of about 20m. It was also assumed that the oil was ARCO (Arctic Crude) due to the location and SG (0.910 kg/m³).

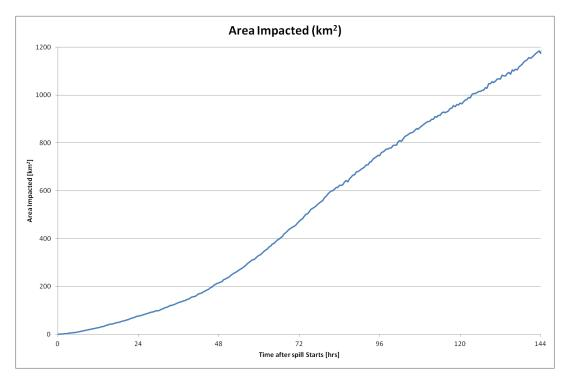
Results

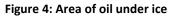
Oil is expected to remain under drifintg ice and travel south west (Figure 1, Figure 3). The full volume of oil released (1,800 m³) is expected to pool under the ice over an area of approximately 1,200 km².













Ecological Impacts

The oil slick is not predicted to impact protected areas within the next 6 days, but could affect local wildlife including seabirds, fish and marine mammals. Marine mammals likely to be present in the spill area are:

- Seals: bearded, harp and ringed
- Whales: beluga, bowhead, humpback and minke;
- Narwhal;
- Killer whales;
- Walrus.

Polar bears have also been seen in the area, but limited data are available. Annex A shows the important ecological areas and the spread and concentration of certain species.

Socio-economic

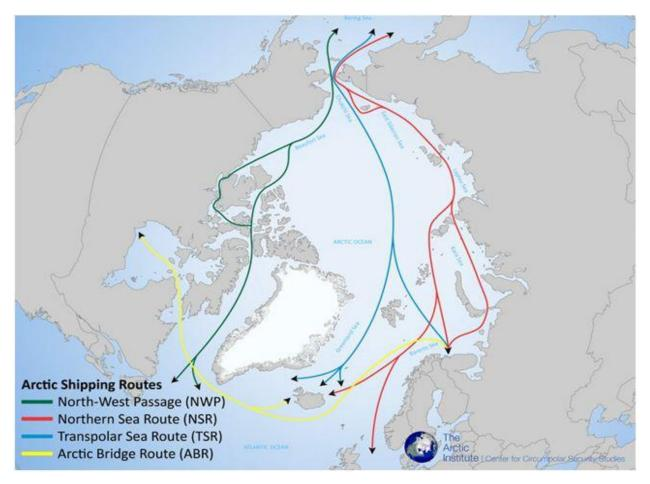


Figure 5: Arctic Shipping Routes



The Prirazlomnaya Platform lies within close proximity to the Northern Sea Route (NSR). The NSR connects trade between Asia and Northern Europe. The NSR is NOT currently open, but is typically navigable between July and November.".

Response Options

Taking into consideration the thickness of the ice sheet, and the current location of the spill, it would be difficult for OSRL to man a traditional response. The ideal option would be to monitor and evaluate the situation, using forecast modelling, preferably stochastic, to predict the movement and weathering effects on the oil. This would help us to be prepared to act once the ice has started to melt making the oil accessible. Some attempts to locate the oil under the ice and cut trenches for skimmers could be made, but this would depend on the availability of response vessels, and their ability to get through the ice, meaning containment options would be limited. In situ burning could be considered, although accelerants would have to be used.

Remarks

The Copernicus Marine Services data is much coarser resolution than what is available through Met.no and NERSC directly. For responders, high quality high resolution forecasts are key to mobilizing response equipment and personnel rapidly to needed areas.

Rapid acquisition and inspection of ocean current and wind data is important in order to evaluate and use data sources for oil spill simulations. The ocean current data must be of a high temporal and spatial resolution to capture tidal effects that greatly affects the transport of oil. Myocean data sets for this region are given on a coarse spatial resolution using daily mean. This is too coarse for accurate predictions of oil spill trajectories with OSCAR. Met.no produces data sets that are on a 1h temporal resolution and 4k spatial resolution. This will give significantly more accurate simulations, however the acquisition, inspection and usage of this data demonstrates that it does not conform to netCDF CF 1.6, which introduces difficulties to use the data without performing significant adaptations. This introduces a risk regarding whether the adaptations are correct and whether the data sets are fully self-describing which must be checked.

In order to perform this operation rapidly and fail-safe, we recommend that high resolution data sets with the purpose accurately modelling oil spills are collected on a data server, including sufficient meta-data to unambiguously describe the data sets and the projections/grids used. We further recommend that data sets conform to the netCDF format and CF 1.6 (or newer) convention. Furthermore, to reduce the risk of data being interpreted wrongly in the oil spill model, vector maps of the ocean current directions and magnitude should be provided for some time intervals. This makes it easy to rapidly check that the data is being used correctly.



The Met.no website has 4 km and 800 m forecast data for ocean winds and currents and runs the TOPAZ sea ice model at coarse resolution.

The International Oil and Gas Producers has funded a project to add capability to major oil spill models, such as the SINTEF Oil Spill Contingency And Response (OSCAR) model, to use the Nansen Environmental and Remote Sensing Center (NERSC) neXtSIM-F model, which is a high resolution elasto-brittle rheology to improve sea ice dynamics.

The NERSC neXtSIM-F 3 km coupled ice ocean model forecast model is available here

https://www.nersc.no/data/nextsim-f

Images of the NERSC neXtSIM-F can be found here

ftp://ftp.nersc.no/pub/Philipp/forecasts/plots 20160510 lowres.png



Annex A

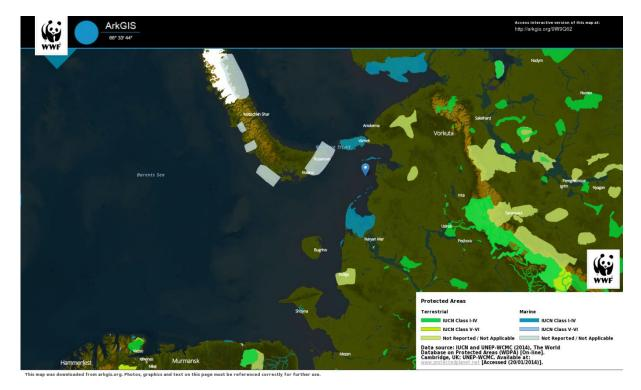
List in annex if you wish to provide any additional information

Important ecological areas in the Arctic:





Protected areas

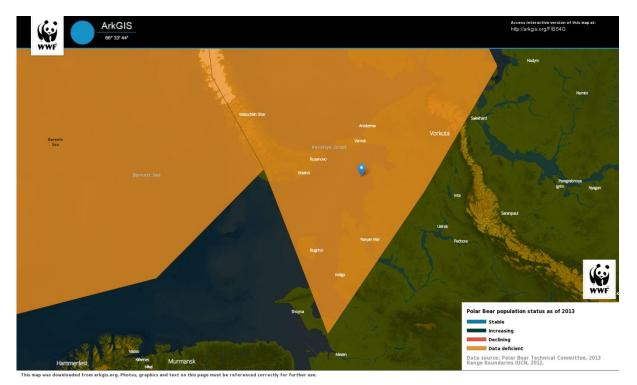


Beluga whale distribution



Polar bear distribution (data deficient)





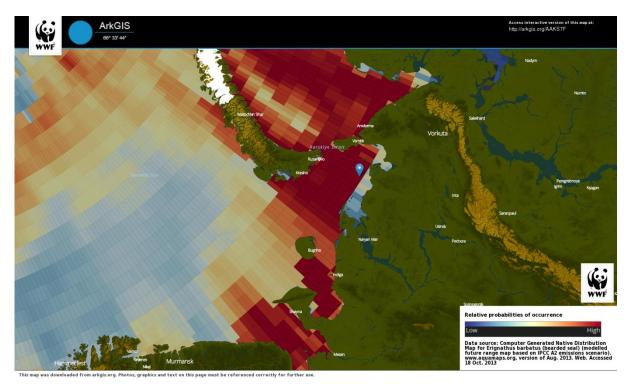
Walrus distribution



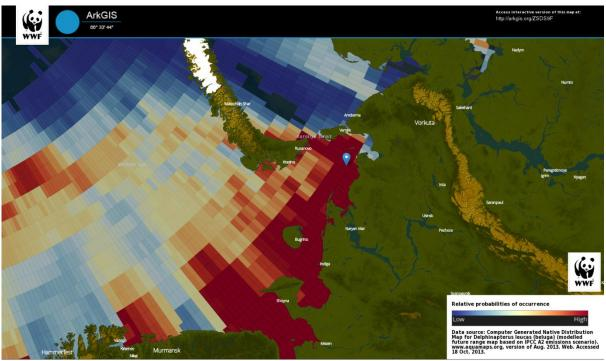
Relative probability of occurrence of marine mammals in the region

Bearded seal



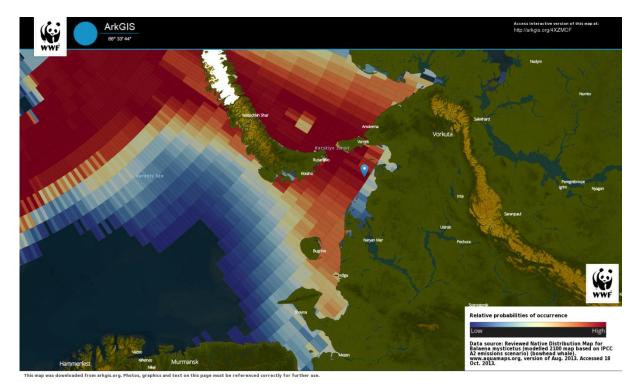


Beluga whale

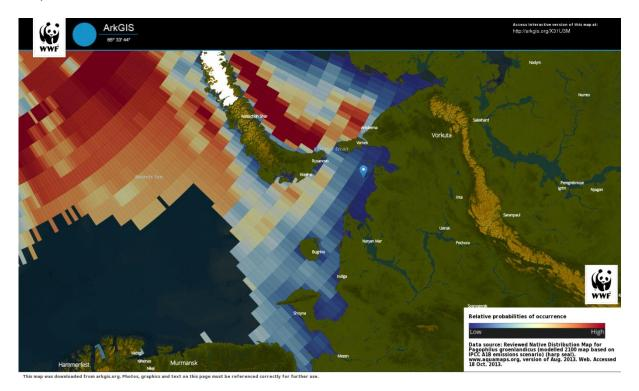




Bowhead whale

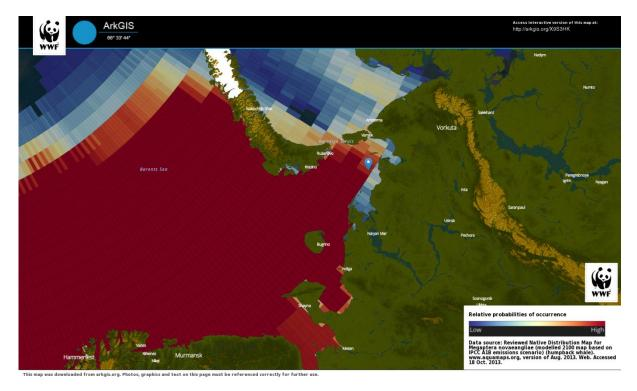


Harp seal

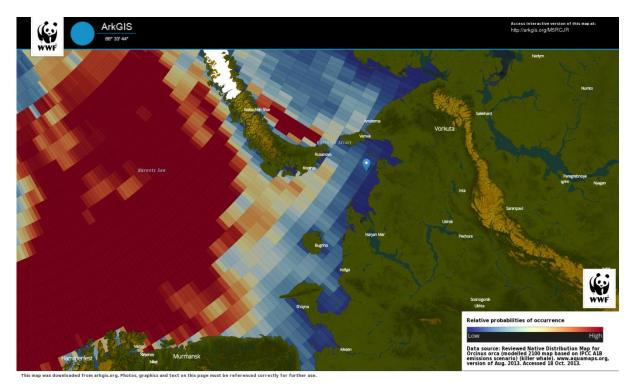




Humpback whale

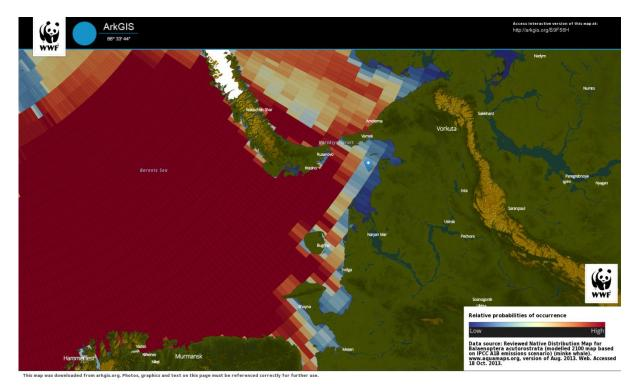


Killer whale

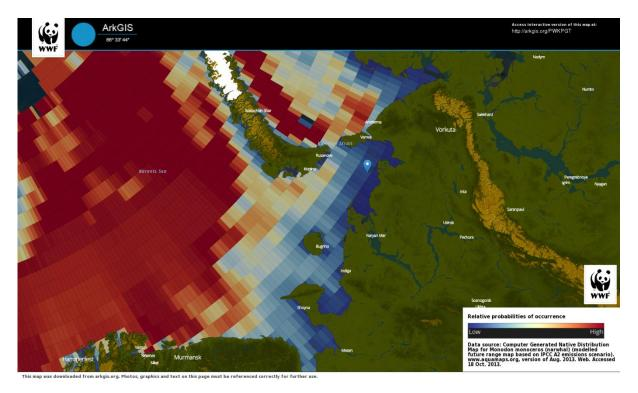




Minke whale

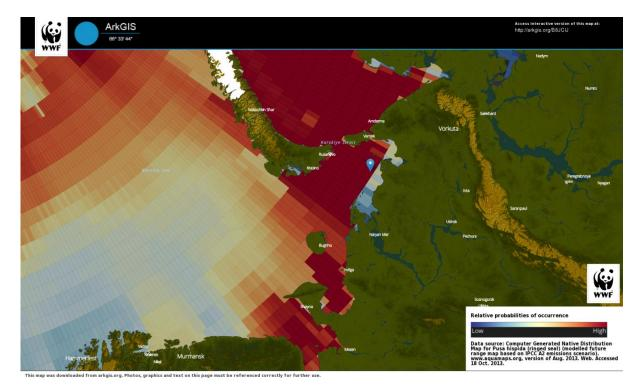


Narwhal





Ringed seal



Walrus

